

## JBLM Airport Compatibility Overlay District

City of Tacoma | Planning and Development Services

Public Hearing 6/4/19 ITEM #24

### OVERVIEW



### Proposal:

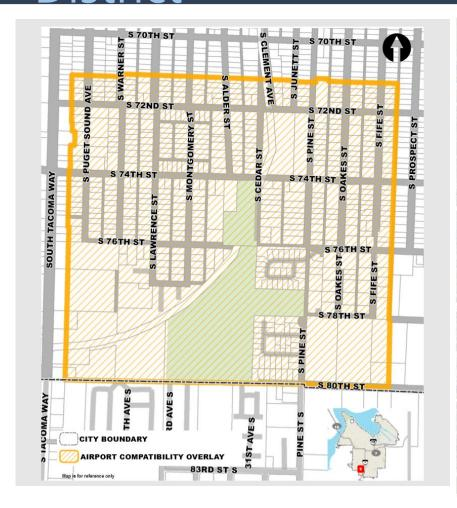
- Enact an Airport Compatibility Overlay District corresponding with JBLM Accident Potential Zone II
  - Limitation of dense development
  - Limitations of hazardous industrial/commercial activates which are incompatible with the flight path

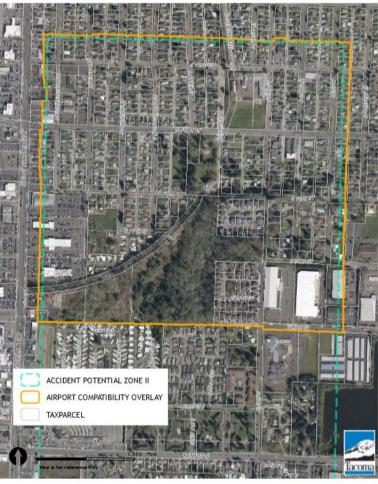
#### Prior actions:

- Planning Commission process -January 16, 2019
- Infrastructure, Planning and Sustainability

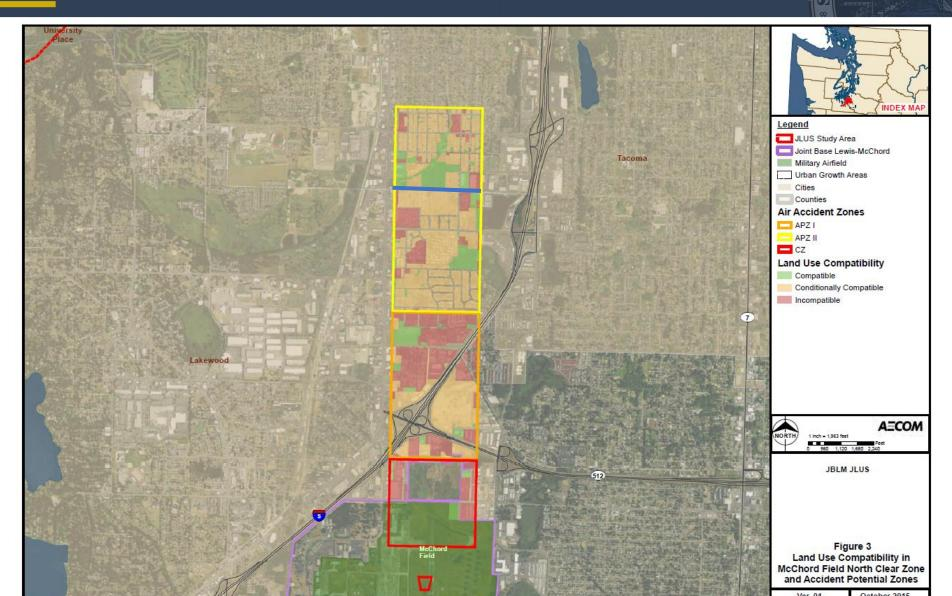
   February 27, 2019
  - Recommendation to clarify intent regarding limitation of expansion of public assembly uses

# Proposed JBLM Airport Compatibility Overlay District





## ••• JBLM: Land Use compatibility



## ··· Background and Intent

- Implement JLUS, U.S. Air Force, Comp Plan policies
- Reduce the scale of damage should a crash occur
- Recognize existing uses and preserve the character of the neighborhood
- Increase awareness of airport compatibility issues





- Prohibit uses associated with denser gatherings (50 people per acre)
- Limit size of neighborhood commercial (7,000 SF)
  - Retail, Restaurant, Office
- Major land use actions must be consistent with ACOD intent (CUPs, Upzoning, Comp Plan)
- Prohibits hazardous industrial features







### Proposal:

- Enact an Airport Compatibility Overlay District corresponding with JBLM Accident Potential Zone II
  - JBLM Airport Compatibility Overlay District
    - Prohibit uses associated with denser gatherings
    - Limit size of neighborhood commercial (7,000 SF)
    - Major land use actions must be consistent
    - Prohibits hazardous industrial features

### Next Steps:

First Reading

Second Reading

June 18, 2019

June 25, 2019