



## Planning Commission Annual Report and Work Program

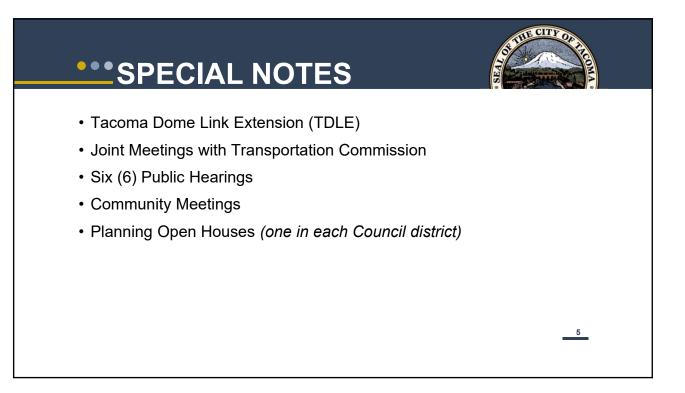
City of Tacoma | Planning and Development Services Department


Infrastructure, Planning and Sustainability Committee Meeting September 4, 2019 ITEM #1







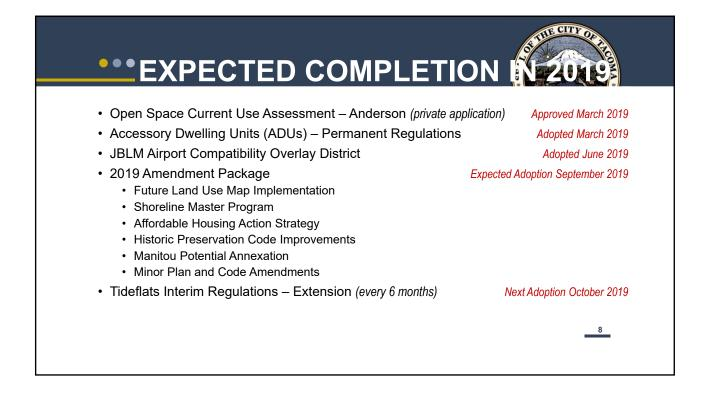




7

## 

- 2018-2020 Work Program
- · Previously postponed projects
- Mandates
- Feedback from Commission
- Council actions and directives
- One Tacoma Comprehensive Plan High Priority Implementation Measures
- · Private applications



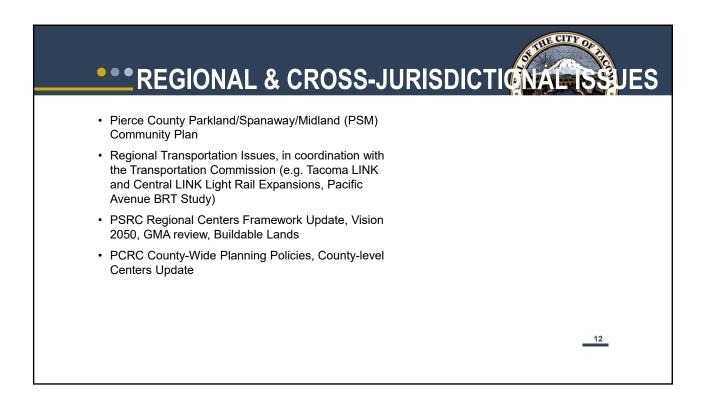




## ••••ON-GOING PLANNING ISS

- Residential Infill Pilot Program Implementation and project reviews
- Tacoma Mall Neighborhood, Hilltop, North Downtown and South Downtown Subarea Plans – Implementation
- Transportation Master Plan Implementation, in coordination with the Transportation Commission (e.g., Six-Year Comprehensive Transportation Program, impact fees study, transportation network planning, streetscape design guidance, signature trails development, etc.)
- Historic Preservation, in coordination with the Landmarks Preservation Commission (e.g. TDR, integration of Historic Preservation Plan with *One Tacoma* Plan, educational programs, etc.)
- Joint Meetings of the Planning Commission with appropriate groups (e.g., the Landmarks Pres. Commission, Transportation Commission, and Neighborhood Councils)
- Citizen Participation and Public Outreach
  Enhancements

11



## EMERGING & DEFERRED I

- Subarea/TOD Corridor Plans (Pacific, Portland, 19th, 6th, South Tacoma Way, etc.)
- Neighborhood Planning Program, including MUC Master Planning/Revitalization Strategies (Proctor, Narrows, McKinley, etc.)
- FLUM Implementation: Area-wide Rezones (Commercial Phase)
- Station Area Plan Portland/I-5 Area
- View Sensitive District Comprehensive Review
- Comprehensive Parking Requirements Review (RPA, refinements along light rail, Mixed-Use Centers, design, etc.)

Increase Neighborhood Connectivity

THE CITY O

13

- Connect south of I-5 to north of I-5 with bike/pedestrian infrastructure
- Infill development focus (complete business districts)
- Institutional Master Plans
- · Local Greenhouse Gas Standards
- · Sea Level Rise and Managed Retreat
- Subarea Plans Periodic Review and Update
- Sign Code Update
- Pre-Annexation and Joint Planning

